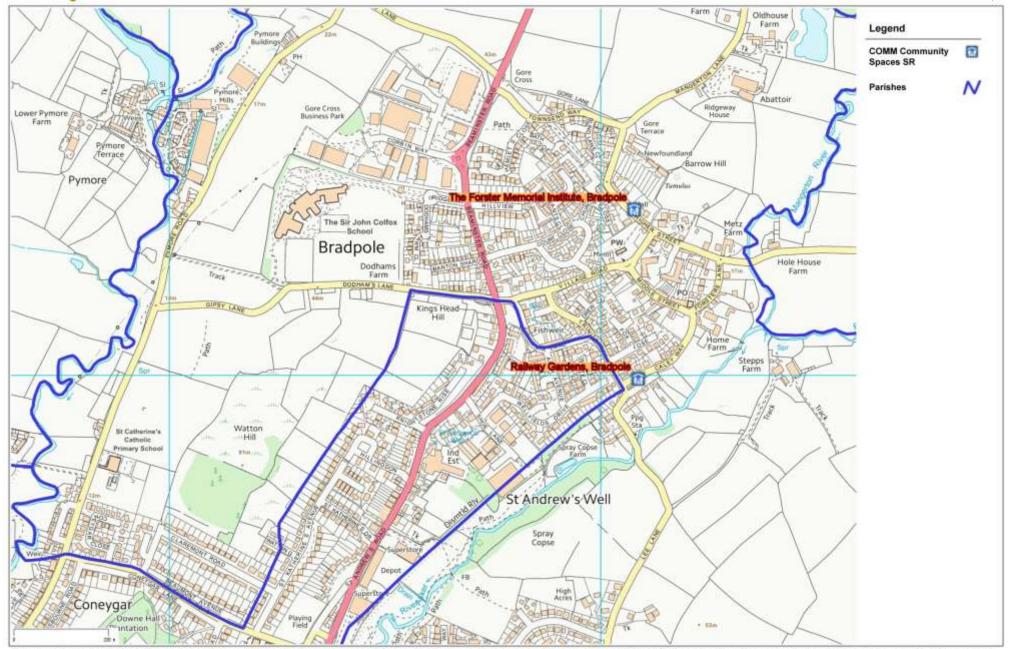
## **Community Spaces**

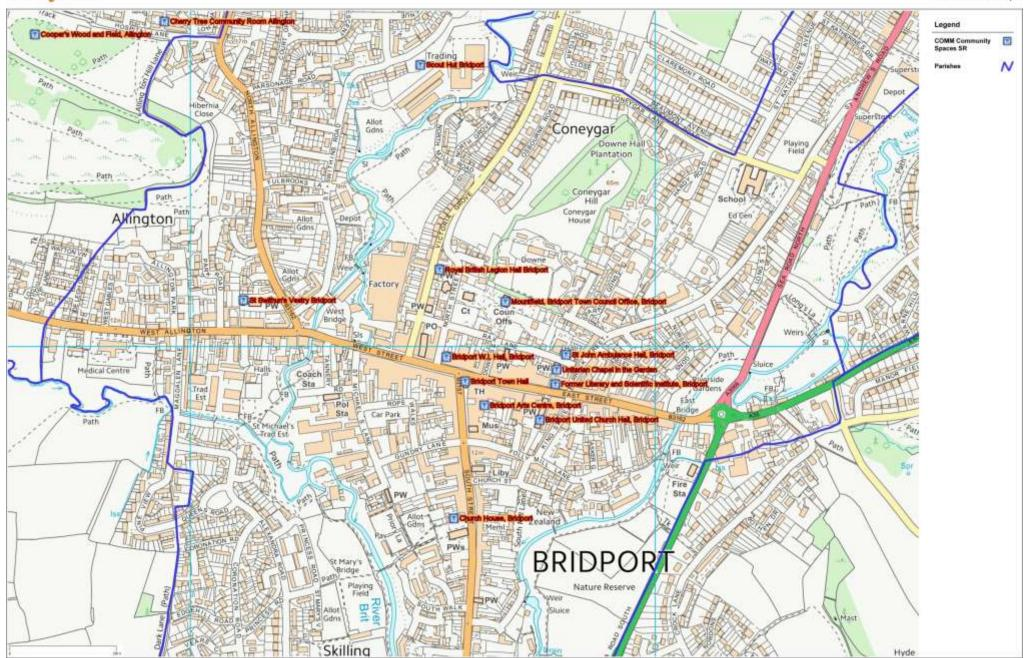
Cooper's Wood and Field, Hospital Lane, Allington	Allington	Leased by Allington Parish Council from the Woodland Trust
Cherry Tree Community Room, Cherry Tree, Allington	Allington	Magna Housing Association
Bothenhampton Village Hall, Bothenhampton	Bothenhampton & Walditch	Bothenhampton Village Hall Management Committee
Walditch Village Hall, Walditch	Bothenhampton & Walditch	Walditch Village Hall Trust
Village Hall / The Forster Memorial Institute, Bradpole	Bradpole	The Forster Memorial Institute Trust
Railway Gardens, Bradpole	Bradpole	Bradpole Parish Council
Church House, South Street, Bridport	Bridport	Parochial Church Council
Bridport Arts Centre, South Street, Bridport	Bridport	Bridport Arts Centre Trust
Bridport United Church Hall, East Street, Bridport	Bridport	Bridport United Church Trust
Unitarian Chapel in the Garden, East Street, Bridport	Bridport	Unitarian Chapel Trust
Bridport Town Hall, Bridport	Bridport	Bridport Town Council
Mountfield, Bridport Town Council Offices, Rax Lane,		
Bridport	Bridport	Bridport Town Council
Bridport Women's Institute Hall, North Road, Bridport	Bridport	Bridport W.I.
St John Ambulance Hall, North Road, Bridport	Bridport	St John Ambulance
Royal British Legion Hall, Victoria Grove, Bridport	Bridport	Royal British Legion
St Swithun's Vestry, North Allington, Bridport	Bridport	Diocese of Salisbury
Scout Hut, St Swithins Road, Bridport	Bridport	Bridport Town Council
Methodist Chapel, West Bay, Bridport	Bridport	The Bridport Area Development Trust
Salt House, West Bay, Bridport	Bridport	Leased by Bridport Town Council from WDDC
Literary and Scientific Institute, East Street, Bridport	Bridport	Leased by Bridport Area Development Trust from DCC
Eype Schoolroom, Eype, Symondsbury	Symondsbury	Eype Schoolroom and Community Trust
Eype Centre for the Arts, Eype, Symondsbury	Symondsbury	Symondsbury Parochial Church Council
Broadoak Hall, Broadoak, Symondsbury	Symondsbury	Broadoak Hall Committee



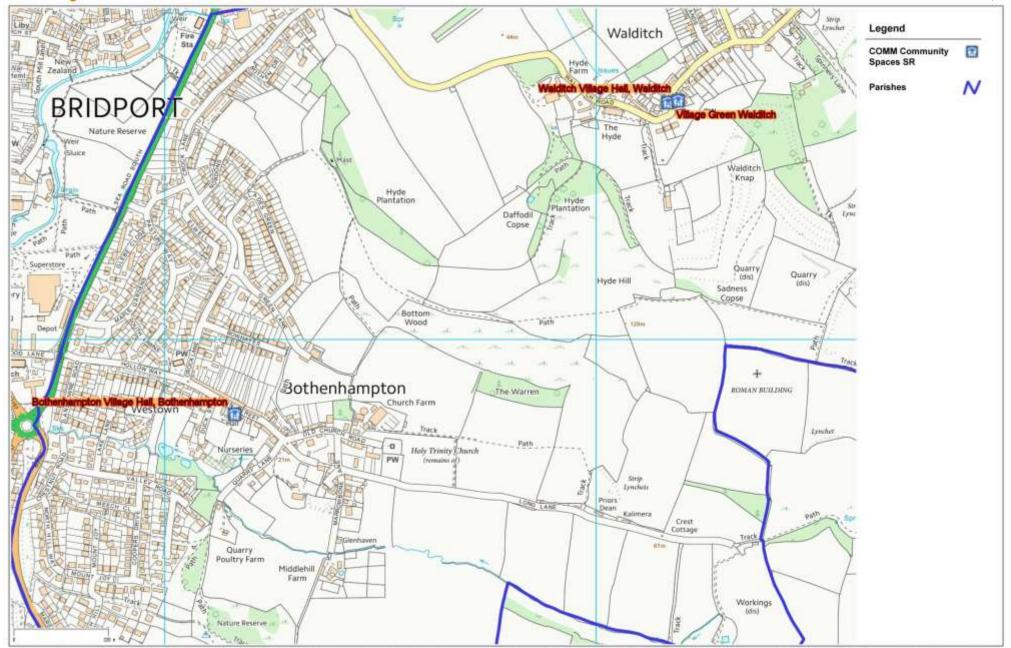




Date Created: 12-10-2016 | Map Centre (Easting/Northing): 347614 / 94113 | Scale: 1:8378 | © Crown copyright and database right. All rights reserved (100050770) 2016 © Contains Ordnance Survey Data: Crown copyright and database right 2016







Date Created: 12-10-2016 | Map Centre (Easting/Northing): 347624 / 92029 | Scale: 1:8378 | © Crown copyright and database right. All rights reserved (100050770) 2016 © Contains Ordnance Survey Data: Crown copyright and database right 2016





Date Created: 12-10-2016 | Map Centre (Easting/Northing): 346187 / 90392 | Scale: 1:8378 | © Crown copyright and database right. All rights reserved (100050770) 2016 © Contains Ordnance Survey Data: Crown copyright and database right 2016







